FY16 RSM IPR Norfolk District, Lower Chesapeake Bay RSM, Doug Stamper NAO RSM POC

BLUF: This RSM effort is intended to match up potential sediment sources and receiver sites around the Chesapeake Bay, look for potential matches across business lines, determine a rough order of magnitude cost for the parings, then evaluate whether a program of bundled projects could

be more cost efficient than individual projects.

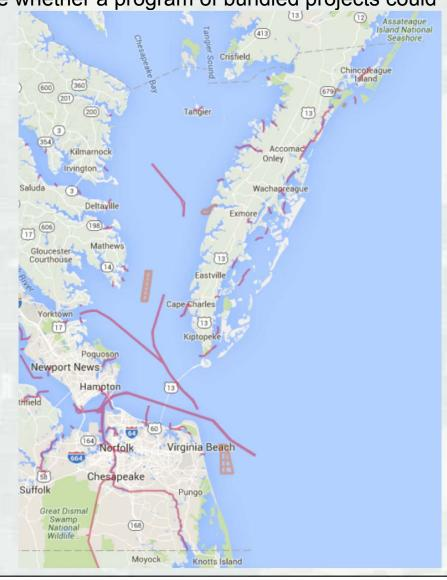
Description/Challenges


- Dredging Need by Localities at Shallow Draft Low Use Nav Projects
- Sea Level Rise/Land Subsidence
- Natural Resources at Risk
- Deepening Projects
- Storm Damages

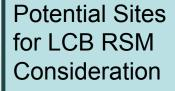
Objectives

- Finding value, cost efficiencies in bundling
- Assign some order of magnitude cost to various dredging/placement combination ideas
- Are sites compatible and, if not, what would need to be done to make them compatible





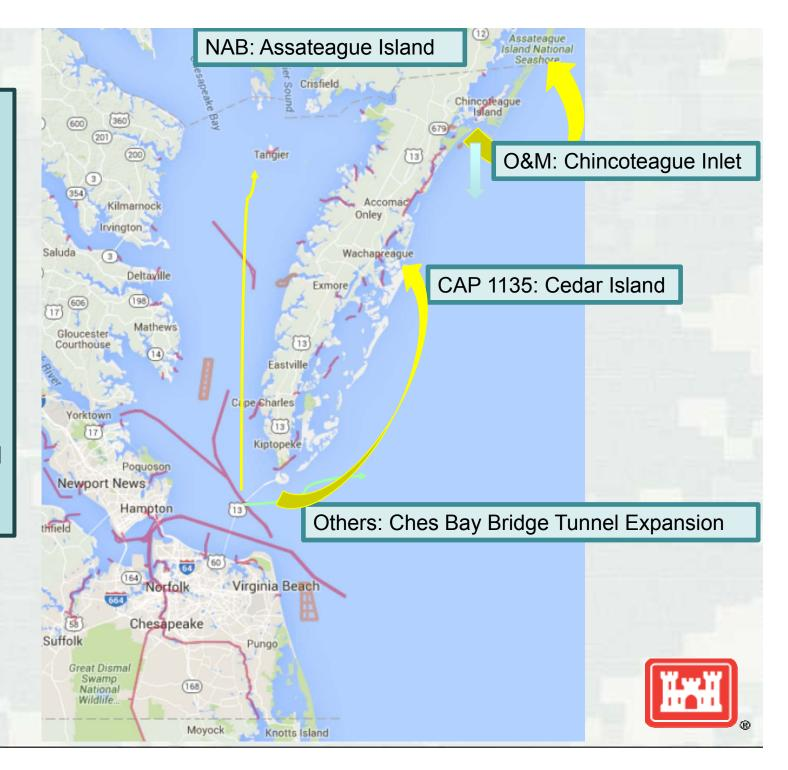




Legend:

Federal Std Plan

Alternative Plan/Leveraged





Some RSM Traction, so far...

Norfolk Harbor Deepening DMMP

- Eastern Shore Navigation Partnership
 - ► County Grant to explore Shallow Draft Low Use
 - ► Middle Peninsula and Northern Neck Public Access Authorities Section 22 Models/Go-Bys
- Chesapeake Bay Bridge Tunnel Expansion





FY16 RSM IPR Norfolk District, Lower Chesapeake Bay RSM, Doug Stamper NAO RSM POC

Accomplishments/Benefits/Lessons Learned/Actions-construction

Introduced RSM Program

Norfolk Harbor 3x3x3 GRR Studies

One Eastern Shore Partnership Meeting

Eastern Shore CZM Grant – Dredging Program with Eastern Shore lead





FY16 RSM IPR Norfolk District, Lower Chesapeake Bay RSM, Doug Stamper NAO RSM POC

What is working? Ups? Success?

Virginia Port Authority and Eastern Shore Navigation Partnership interest

What is not working? Downs? Issues?

Slow Start
Eastern Shore Report Due in August to satisfy grant stipulations





FY16 RSM IPR

Norfolk District, Lower Chesapeake Bay RSM, Doug Stamper NAO RSM POC

District/Other USACE PDT Members

Doug Stamper, RSM POC NAB?

Stakeholders and Partners

Eastern Shore Partnership Virginia Port Authority?

Leveraging/Collaborative Opportunities

Beneficial Use Team – Prior work
O&M, General
RSM





FY16 RSM IPR

Norfolk District, Lower Chesapeake Bay RSM, Doug Stamper NAO RSM POC

Value to the Nation

- Value added
- Value of increased capacity in placement area
- Value of sediments used down drift/stream
- Accomplish Shallow draft low use projects
- Leveraging resources
- \$/habitat credits
- Environmental benefits
- Make gains where lost in absence of shallow draft low use
- Improved partnerships, happy stakeholders
- Permitting and compliance requirements improved (cost savings from reduction in requirements)
- Capacity of placement site saved and therefore \$ saved on coordination, surveys, modeling, etc. to designate a new placement site not needed for xyears





